WHY

This poster is a powerful demonstration as to the value of global monitoring - from surface sites. Well calibrated robots (under the umbrella of AERONET) measure atmospheric radiation under cloud free conditions. This permits a complete definition of all aerosol (column) properties: optical depth, size-distribution and absorption. Applications include evaluations of a-priori assumptions in satellite retrievals or ways to link surface and column data. Here, AERONET data in conjunction with satellite patterns set constraints to simulated aerosol properties and forcing.





Stefan Kinne (1) and AERONET-group (2) (1) Max-Planck Institute for Meteorology, Hamburg (2) NASA Goddard Space Flight Center, Greenbelt

AERONET

a worldwide network of robotic sun/sky photometers

- supervised at NASA-Goddard [Holben, Eck, Smirnov, Tanre, Dubovik]
- retrieved visible properties up to 1/hour (sky-scanning mode) ;
- aerosol optical depth (regionally corrected with MODIS data)
- aerosol absorption (refractive indices) ⇒ single scattering albedo
- aerosol size-distribution (22 size-bins) ⇒ effective radius (vol/sur)
- water vapor column (from direct attenuations at 0.94um wavelength)

Seasonal Averages



toa -Forcin

sur -Forcin

atm -Forcing

MAN

DJF

DJF

MAN

Statistics of 100 AERONET sites are displayed as seasonal averages DJF: December, January, February MAM March, April, May JJA: June.July, August September, October, November SON

The Earth's View results are displayed in identical sized frames

Retrieved Properties

Aerosol optical depth (upper left)

regionally adjusted with MODIS retrievals Aerosol absorption (upper right)

product of optical depth and co- single scattering albedo

Forcing with ISCCP clouds

Atmospheric water vapor (middle left) based on direct attenuation in the .94 μ m water band

Lidar ratio (extinction / backscatter) (middle right) based on retrieved aerosol size / ref.index (at 0.55µm)

Aerosol mass (lower right)

wet' aerosol mass based on retrieved size-distribution Aerosol effective radius (lower right)

volume to surface area ratio of retrieved size-distributions (note: black squares in figure exceed the maximum on the given [linear] scale)

JJA

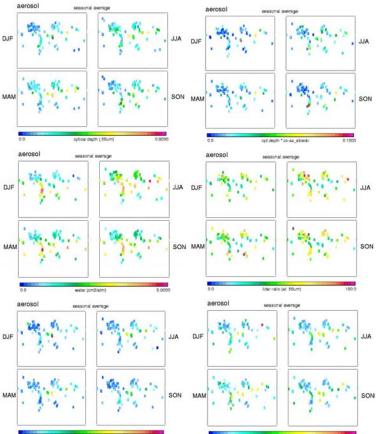
SON

JJA

SON

JJA

SON



Forcing

What is aerosol forcing?

The resulting difference to the atmospheric energy balance from [simulations with aerosol] minus [simulations without aerosol]

What data were used?

- apply AERONET data to prescribe the aerosol properties
- apply MODIS based solar surface albedos (visible and near-IR)
- apply cloud statistics (ISCCP) high/mid/low cloud-cover (optional)

What quantities were calculated?

- net-flux changes (W/m2) at top of atmosphere ('climate' effect)
- net-flux changes (W/m2) at the surface (⇔ surface processes)
- net-flux changes (W/m2) in the atmosphere (⇒ atm. dynamics)

Take Home Message

AERONET inversions define all aerosol properties many comparisons to other methods possible !

for example aerosol optical depth (yearly averages) ⇒

- AERONET statistics combined with satellite data can extend local statistics to regional averages
- can permit regional forcing estimates (surf.albedo)
- Aerosol Direct FORCING is influenced by
 - location (length of day / sun-elevation) • underlying surface (e.g. water vs. clouds or ice)
 - aerosol concentration and
 - aerosol type (size and composition)

with these particular aerosol type tendencies...

biomass: less likely to cool (ToA), strong atmos. heating dust: more likely to cool (ToA), weak atmos. heating urban: atmospheric heating increases with pollution ... many detected forcing results are better understood

clouds: reduce forcing (to about 2/3 of clear-sky value)




Satellites/Ground Mo - MODIS (.55µm)


A,n - AVHRR (.63µm)	
A,g - AVHRR (.55µm)	
To - TOMS (.55 μm)	
Po - POLDER (.87µm)	

note: all data are shown

to .55µm wavelength

To - TOMS (.55 μm)		
Po - POLDER (.87µm)) 🧉 🖡	
Aer - Aeronet (.55µm)		





cerosol optical ceptr (.55um)

0.8000







apply MODIS retrievals (at diff. scales) to remove local character