
# VIIRS aerosol algorithm and products. Report to AEROCOM, September 2013.

Lorraine A. Remer JCET UMBC



### Suomi-NPP satellite launched 28 October 2011






<u>VIIRS:</u> Visible-Infrared Imager/Radiometer Suite

<u>CrIS:</u> Cross-track Infrared Sounder


<u>CERES:</u> Cloud and Earth Radiant Energy System

<u>ATMS:</u> Advance Technology Microwave Sounder <u>OMPS:</u> Ozone Mapping

and Profiler Suite



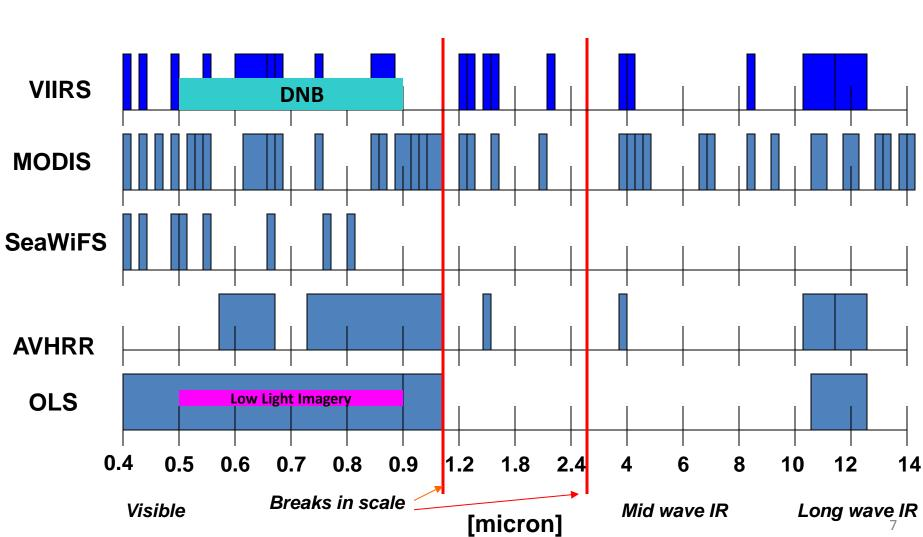
**VIIRS: Visible-Infrared** Imager/Radiometer Suite CrIS: Cross-track **Infrared Sounder HIRS CERES: Cloud and Earth Radiant Energy System CERES ATMS: Advance Technology Microwave** Sounder AMSU **OMPS: Ozone Mapping** and Profiler Suite OMI



**VIIRS: Visible-Infrared** Imager/Radiometer Suite MODIS/AVHRR/ SeaWIFS CrIS: Cross-track **Infrared Sounder HIRS CERES: Cloud and Earth Radiant Energy System CERES ATMS: Advance Technology Microwave** Sounder AMSU **OMPS: Ozone Mapping** and Profiler Suite OMI

Name	Organization	Major Task
Kurt F. Brueske	IIS/Raytheon	Code testing support within IDPS
Ashley N. Griffin	PRAXIS, INC/NASA	JAM
Brent Holben	NASA/GSFC	AERONET observations for validation work
Robert Holz	UW/CIMSS	Product validation and science team support
Nai-Yung C. Hsu	NASA/GSFC	Deep-blue algorithm development
Ho-Chun Huang	UMD/CICS	SM algorithm development and validation
Jingfeng Huang	UMD/CICS	AOT Algorithm development and product validation
Edward J. Hyer	NRL	Product validation, assimilation activities
John M. Jackson	NGAS	VIIRS cal/val activities, liaison to SDR team
Shobha Kondragunta	NOAA/NESDIS	Co-lead
Istvan Laszlo	NOAA/NESDIS	Co-lead
Hongqing Liu	IMSG/NOAA	Visualization, algorithm development, validation
Min M. Oo	UW/CIMSS	Cal/Val with collocated MODIS data
Lorraine A. Remer	UMBC	Algorithm development, ATBD, liason to VCM team
Andrew M. Sayer	NASA/GESTAR	Deep-blue algorithm development
Hai Zhang	IMSG/NOAA	Algorithm coding, validation within IDEA


# Heritage Capabilities



From Ed Hyer, NRL

VIIRS is a multiwavelength imager, like MODIS with <u>similar</u> wavelength bands in the aerosol range


	MODIS	VIIRS
Orbit altitude	690 km	824 km
Equator crossing time	13:30 LT	13:30 LT
Granule size	5 minutes	86 seconds
swath	2330 km	3000 km
Pixel nadir	0.5 km	0.75 km
Pixel edge	2 km	1.5 km



MODIS 0.66 – 0.55 – 0.47 μm 2 Sep 2012 21:40 UTC VIIRS  $0.67 - 0.55 - 0.49 \ \mu m$  2 Sep 2012  $20:24:27.8 \ UTC$ 

MODIS swath edge 'bowtie' effect

# VIIRS doesn't have this



	MODIS	VIIRS
Product resolution nadir	10 km and 3 km	6 km and 0.75 km
Product resolution edge	40 km and 12 km	12 km and 1.5 km
Products land	AOT	AOT, (suspended matter)
Products ocean	AOT, fine mode fraction	AOT, Angstrom exponent, (suspended matter)

Suspended matter is a *qualitative* index designating aerosol type.

It has no MODIS heritage, and is currently under development with no access to users. EDR is Environmental Data Record (Think Level 2 data product)

SDR is Sensor Data Record (Think Level 1b)


IP is Intermediate Product (No MODIS counterpart).

IP AOT is at 0.75 km nadir, no aggregation

EDR is the aggregation of 8x8 IP retrievals

# **IP product**







# 35 individual 0.75 km 1 value of AOT to represent AOT retrievals the entire box

# **IP product**





EDR product is aggregated from IP product, using complex decision tree involving QA. Not from original radiances

# **Ocean algorithm differences from MODIS**

No 550 nm channel in the retrieval

Dynamic glint mask

Variable wind speed

But otherwise every inch a Tanré ocean retrieval, just like MODIS

# Land algorithm differences from MODIS

VIIRS retrieval is NOT a Kaufman retrieval, and NOT a Levy retrieval

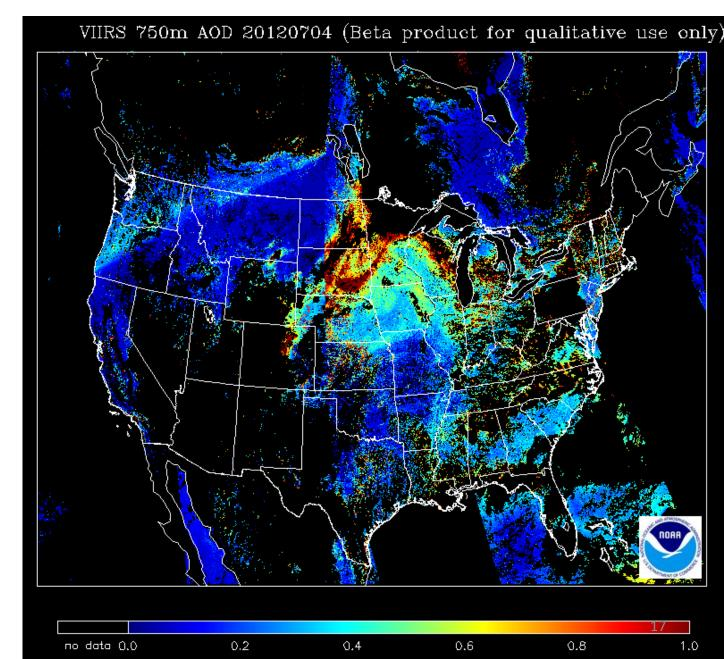
VIIRS: 0.412 μm, 0.444 μm, 0.486 μm, 0.672μm, 2.257 μm MODIS: 0.466 μm, 0.665 μm, 2.13 μm

VIIRS: Chooses from 5 discrete aerosol models MODIS: mixes two assigned models

VIIRS: does atmospheric correction and solves for  $\rho_{surf}(\lambda)$ MODIS: that's crazy!

VIIRS: fits to expected spectral shape of  $\rho_{surf}$ MODIS: assumes spectral shape and fits to  $\rho_{TOA}$ 

### VIIRS AOT 550 nm 4 July 2012 IP 750 m



### Kondragunta

### VIIRS AOT 550 nm 4 July 2012

### 20704 (Beta product for qualitative use only)

# 18 0.2 0.4 0.6 0.8 1.0 no data 0.0

# VIIRS RGB 4 July 2012 19:07 UTC

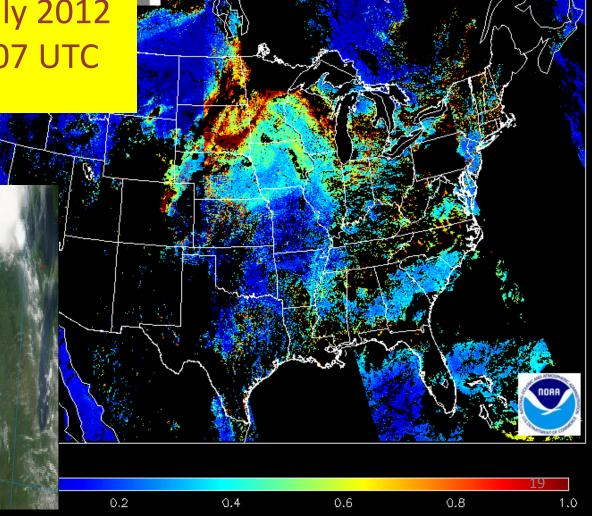


#### 20704 (Beta product for qualitative use only)

# MODIS RGB 4 Jul 2012 19:40 UTC

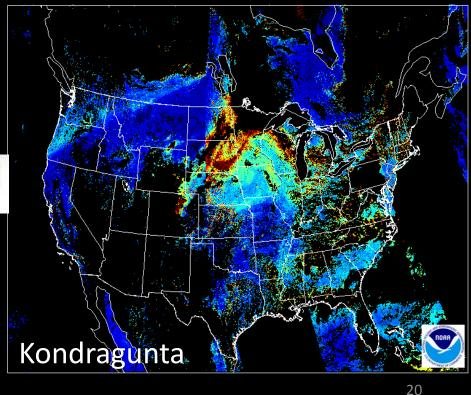


(ine



### VIIRS AOT 550 nm 4 July 2012 IP 750 m

VIIRS 750m AOD 20120704 (Beta product for qualitative use only)




0.4

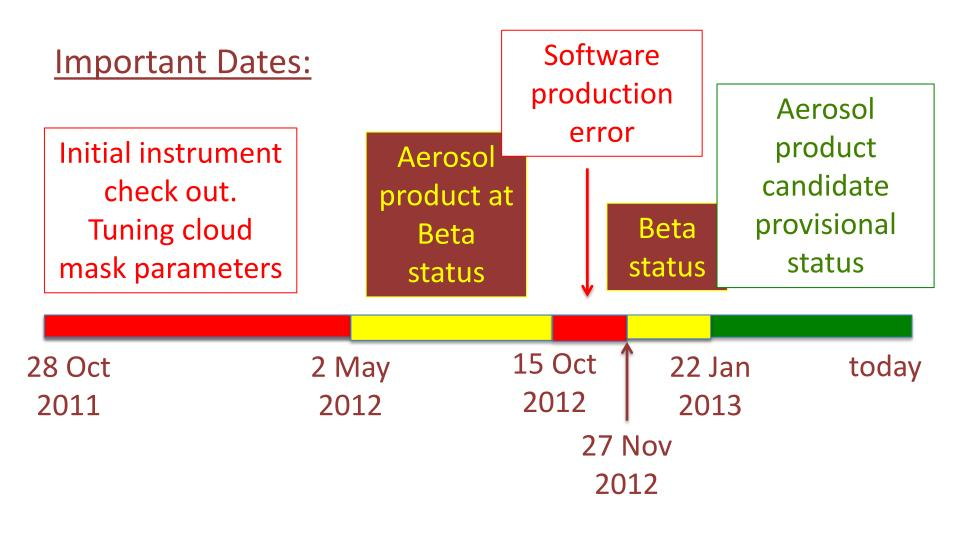
0.6

0.8

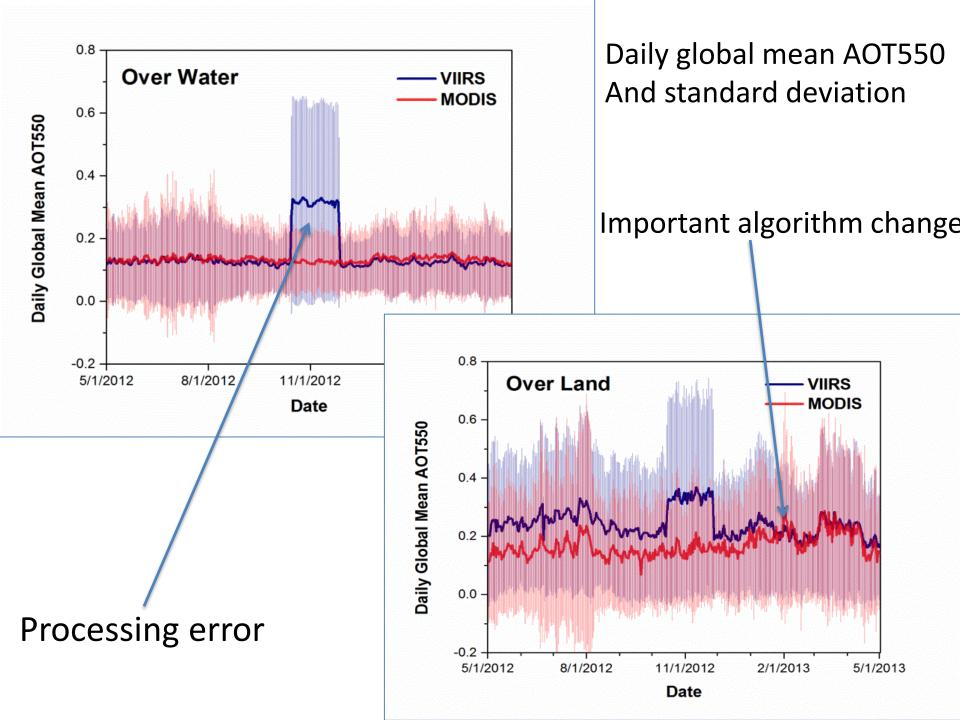
no data 0.0

0.2



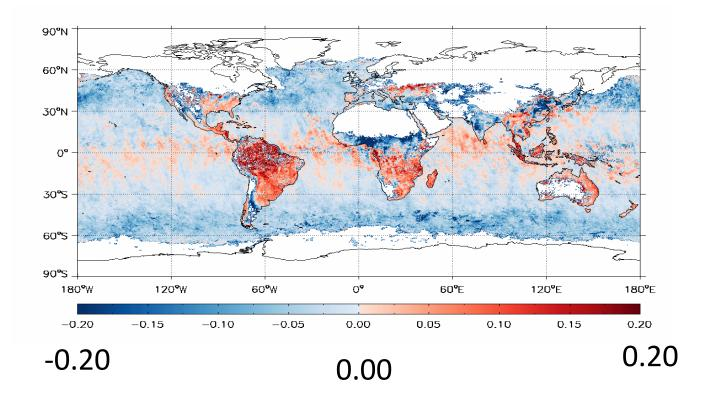


<u>Red periods</u>: DO NOT USE the product. <u>Beta</u>: Use with caution. Known biases. Frequent changes. <u>Provisional</u>: Improved from Beta. Still under close scrutiny.

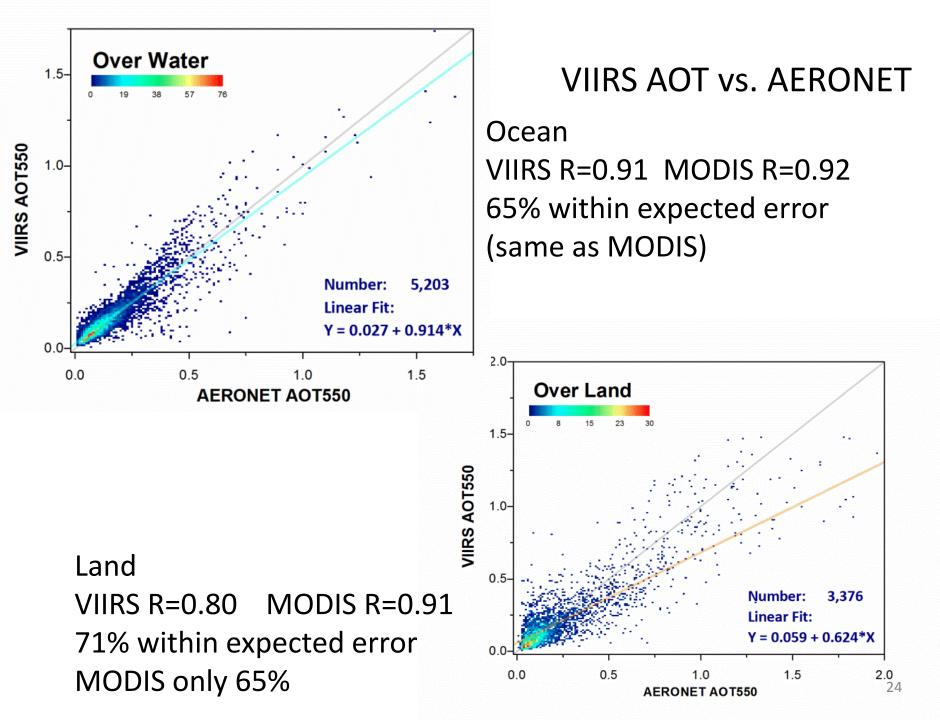


### NOT collocated: both algorithm and sampling differences

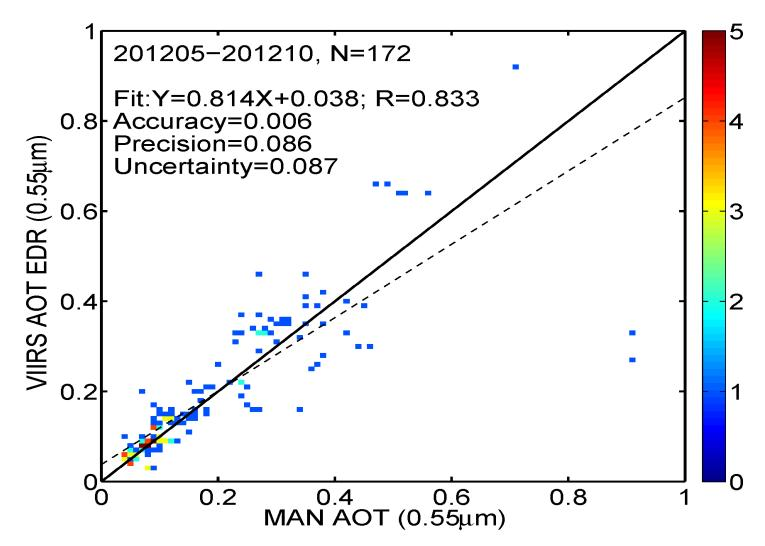
### VIIRS AOT550 – MODIS AOT550



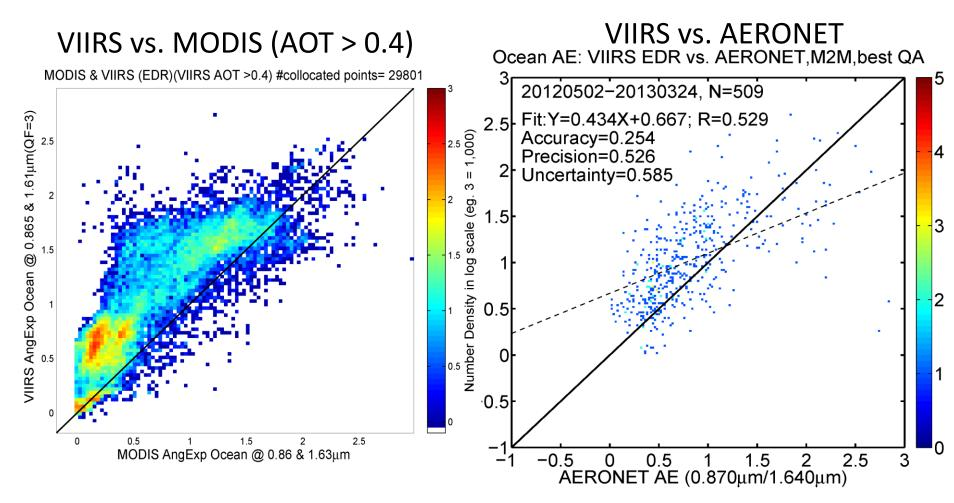
VIIRS team is attacking this problem now by linking surface assumptions to NDVI\_SWIR



### VIIRS vs. MAN



# **Angstrom Exponent Over Ocean**



VIIRS aerosol product is quickly progressing to MODIS level of validity

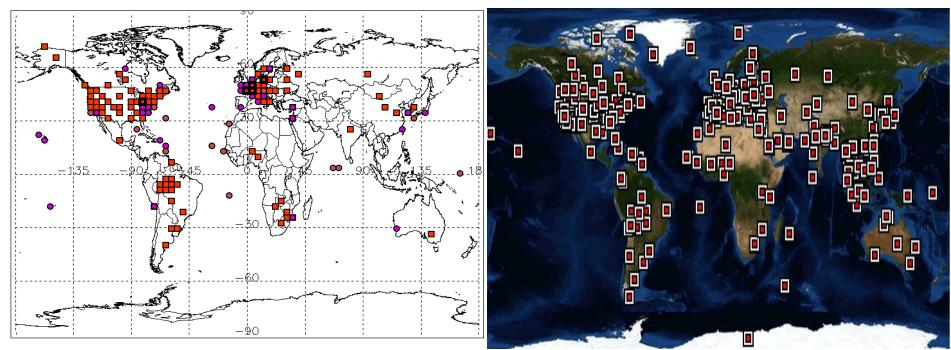
**Needs Deep Blue.** 

# In perspective

VIIRS vs. MODIS algorithm evolution

3 years after Terra launch

1 year after Suomi-NPP launch



Global validation heavily weighted to Eastern U.S. and western Europe, with Amazon also wellrepresented.

ALL VEGETATED SURFACES

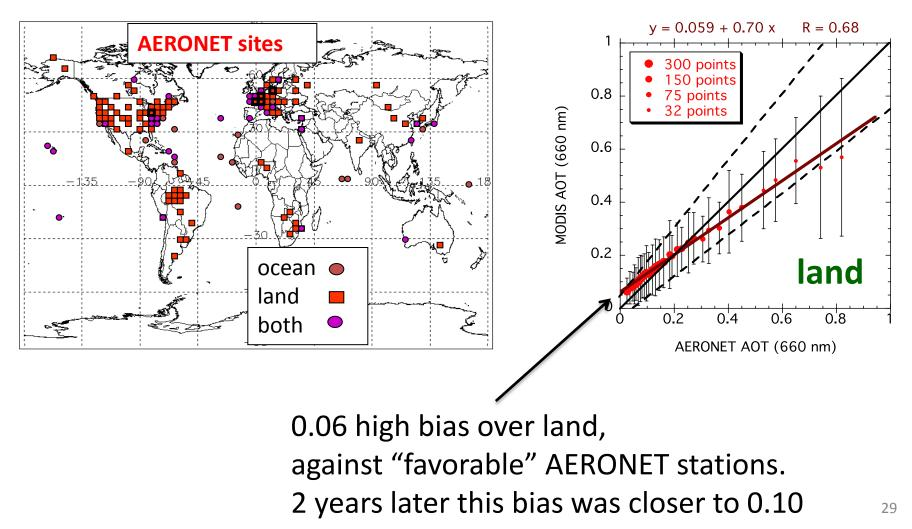
In time AERONET spread out to less desirable surfaces and MODIS retrieval "got worse"

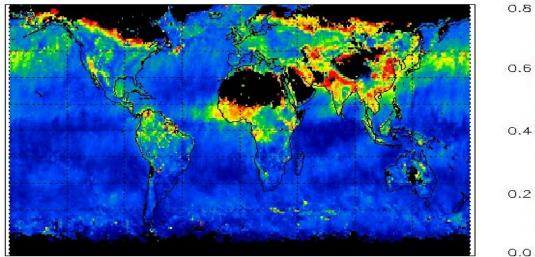
VIIRS is facing a harder "audience"

# In perspective

### MODIS aerosol validation 2000-2002


### (3 years after Terra launch)

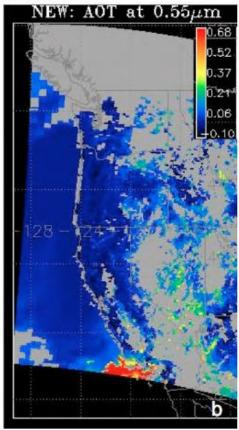




Sep 30, 2003; 17:55 UTC

4 years after launch and still plagued by Spring thaw snow melt and artificial AOT of 0.2 to 0.3 over low NDVI areas and places with complex topography, which was finally eliminated in 2006 (6 years after launch)





### In perspective VIIRS vs. MODIS algorithm evolution

It's only been 2 years since launch of VIIRS

 Already VIIRS is producing AOT and AE with accuracy equal to MODIS that took MODIS 4 to 6 years to accomplish!

From the MODIS perspective, VIIRS is advancing at light speed, and people need to be patient with their expectations.

The main obstacle to VIIRS aerosol success will be data dissemination, not data quality.

### Obtaining VIIRS aerosol data and documentation

Data (not SM) are available through CLASS: <a href="http://www.class.noaa.gov">http://www.class.noaa.gov</a>

A "back door" for data via the IDEA site: <u>https://www.star.nesdis.noaa.gov/smcd/spb/aq/index\_viirs.php?product\_i</u> <u>d=4</u>

Another back door to get *gridded data* (0.25 degree) <u>http://www.star.nesdis.noaa.gov/smcd/emb/viirs\_aerosol/index.php</u>

Users' guide available at: <a href="http://www.star.nesdis.noaa.gov/jpss/ATBD.php#S126472">http://www.star.nesdis.noaa.gov/jpss/ATBD.php#S126472</a>

README file under VIIRS aerosol (AOT) at: <u>http://www.nsof.class.noaa.gov/saa/products/welcome</u>

Other documents are available at: <a href="http://npp.gsfc.nasa.gov/science/documents.html">http://npp.gsfc.nasa.gov/science/documents.html</a>

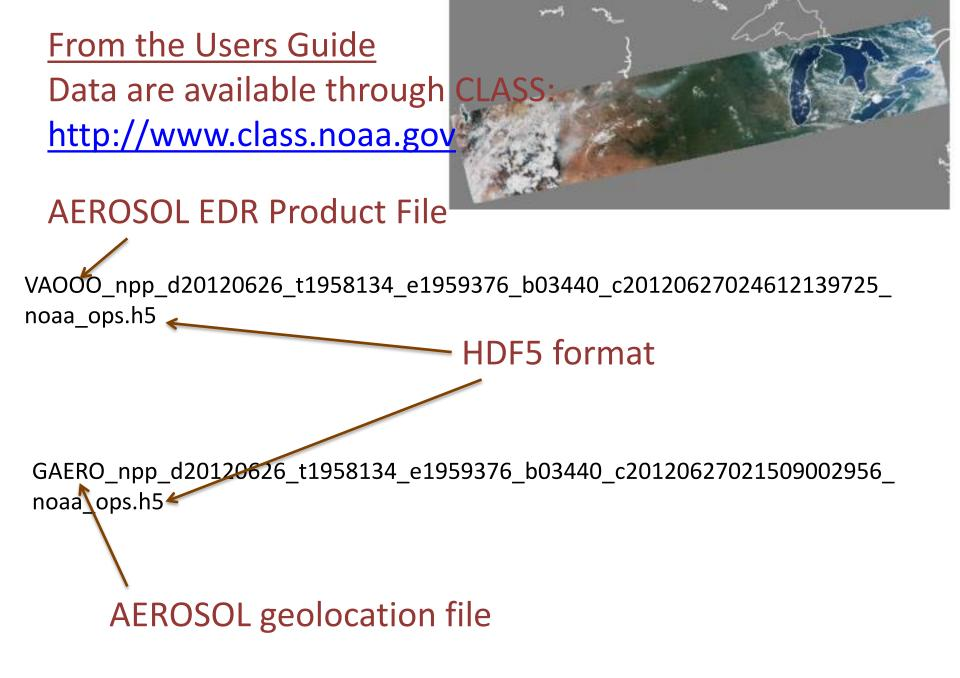
In addition...

2 papers in revision for publication in JGR

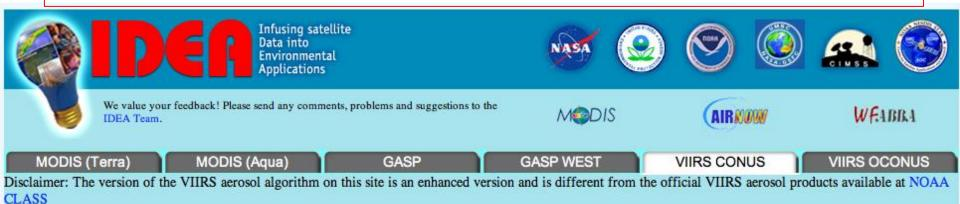
Jackson et al. To explain the algorithm

Liu et al. To demonstrate preliminary evaluation

From the Users Guide Data are available through CLASS: http://www.class.noaa.gov **AEROSOL EDR Product File** VAOOO\_npp\_d20120626\_t1958134\_e1959376\_b03440\_c20120627024612139725\_ noaa ops.h5 HDF5 format GAERO\_npp\_d20120626\_t1958134\_e1959376\_b03440\_c20120627021509002956\_ noaa ops.h5 **AEROSOL** geolocation file



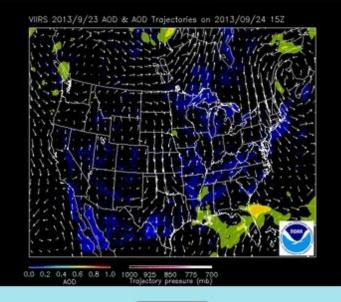
# Back door #1: U.S. real-time imagery/animations



Regional plots of VIIRS aerosol optical depth (AOD)



### 48-hour aerosol trajectory forecast, with model winds and precipitation



View latest

# Back door #2: Global gridded data

### NOAA STAR CENTER FOR SATELLITE APPLICATIONS AND RESEARCH

#### Search STAR websites

»	STAR / SMCD / VIIRS Aerosol
	Calibration and Validation
	Home >>

Go

>> Products

>> Data content and format

>> Evaluation

>> Documents

» Known Problems

»Team

» Links

Data and images displayed on STAR sites are provided for experimental use only and are not official operational NOAA products. <u>More information>></u>

#### STAR / SMCD / VIIRS Aerosol Calibration and Validation

#### Aerosol from SNPP/VIIRS

The Visible/Infrared Imaging/Radiometer Suite (VIIRS) sensor onboard the Suomi National Polar-orbiting Partnership (SNPP) satellite was launched into Sun-synchronous orbit with a 13:30 Local Time of Ascending Node (LTAN) in October 2011. The raw VIIRS measurements of reflected and thermal radiances are presented as dimensionless "counts" and stored in Raw Data Records (RDRs). The RDRs are processed with calibration and geo-location information, and are presented with engineering units of radiance and quality flags as Sensor Data Records (SDRs). SDRs are used to derive Envoronmental Data Records (EDRs), geophysical parameters, including aerosols. SNPP VIIRS provides a key set of aerosol EDRs based on daily global observations from space. These products are the

Aerosol Optical Thickness (AOT), providing a measure of the aerosol content of the atmospheric column,

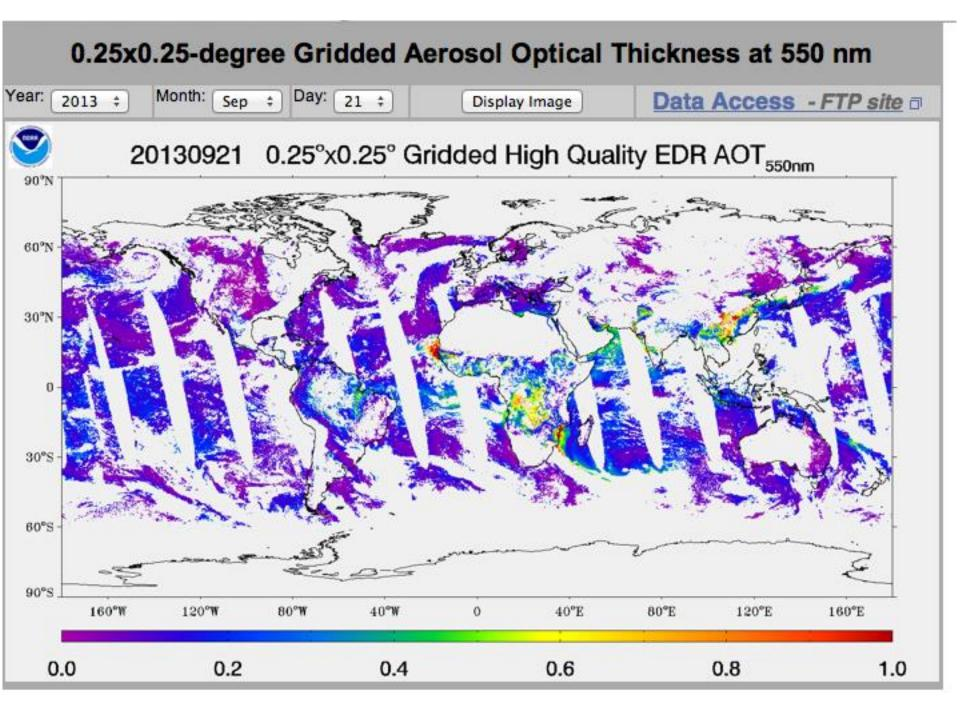
Aerosol Particle Size Parameter (APSP), given as the Angström Exponent (AE), a qualitative measure of particle size with larger AE corresponding to smaller particles, and vice-versa,

Suspended Matter (SM), indicating the presence of dust, smoke, sea salt, volcanic ash above a threshold amount.

#### Global gridded aerosol optical thickness

The operational VIIRS 550-nm AOT EDRs at nominal 6-km resolution, and collected during a 24-h period, are gridded on a regular 0.25 x 0.25-degree equal angle (~28x28 km at the equator) grid. Maps of these daily gridded AOTs can be displayed <u>here</u>.

Careers • Intranet • Contact • Skip navigation



The VIIRS *sensor* is sufficient to match MODIS aerosol capabilities, but is not another MODIS.

The VIIRS aerosol *algorithms* are NOT the same as MODIS algorithms.

There is no Deep Blue.

VIIRS AOT product is good and is approaching MODIS accuracies. It will be VERY GOOD in about a year. Ocean is already very good.

VIIRS Suspended Matter is under development. (Aerosol type)

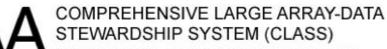
A back door to obtain GLOBAL GRIDDED (0.25 degree) AOT is available.

No plans for reprocessing and data record is not continuous. Know the time line.

Read the documentation for caveats.

# **BACK-UP**





Please select a product to search

NATIONAL OCEANIC AND ATMOSPHERIC ADMINISTRATION

» CLASS Home » Login » Register

» Help » About CLASS » RSS

CLASS Help 
 All NOAA

#### Around CLASS

>> Home

- >> Search for Data
- >> Upload Search
- >> Search Results
- >> Shopping Cart
- >> Order Status
- » Help
- **User Account**
- >> User Profile
- >> User Preferences
- **Advanced Options**
- >> Download Keys
- **Release Info**
- >> Version 6.2.4 September 17, 2013
- **Other Links**
- >> CLASS Home
- » NODC
- » NCDC
- » NGDC



#### NEWS

#### CLASS will be unavailable 9/24/2013 from 1300-1900 UTC (9AM-3PM EDT):

On September 24, 2013, from 1300-1900 UTC (9AM-3PM EDT) CLASS will be conducting a system-wide maintenance, which will require all CLASS web services and subscription services to be off-line during the planned 6 hour maintenance window. However, ftp access to completed orders will still be available to users. If you have any questions, please contact CLASS Help Desk

#### Attention CLASS users (09/10/13):

On September 19, 2013, one of the CLASS sites will change IP addresses for ftp.class.ncdc.noaa.gov from 152.53.15.180 to 204.62.251.180. If you have firewall rules including this IP address, please update them accordingly. If you have questions, please contact class.help@noaa.gov

#### Attention Suomi NPP Users:

The most recent global NPP operational products are now available in daily tar files for quick and easy downloads at: ftp://ftp-npp.class.ngdc.noaa.gov/. Please see the NPP help page for instructions. Up to the most recent 90 days of data will be available for direct online access.

#### SEARCH FOR DATA

ONO

>>s

Environmental Data from
Polar-orbiting Satellites

\$ »GO

Environmental Data from Geostationary Satellites

\* Defense Meteorological Satellite Program (DMSP)

Suomi National Polar-orbitir
Partnership (NPP)

Sea Surface Temperature da (SST)

,,,,

\* RADARSAT

Altimetry / Sea Surface Heig Data (JASON-2)

Global Navigation Satellite
Systems (GNSS)

\* Other - Miscellaneous products in CLASS

#### SEARCH COLLECTION METADA

»GO

Hurricane Katrina GOES 08/28/05

#### NEWS

#### CLASS will be unavailable 9/24/2013 from 1300-1900 UTC (9AM-3PM EDT):

On September 24, 2013, from 1300-1900 UTC (9AM-3PM EDT) CLASS will be conducting a system-wide maintenance, which will require all CLASS web services and subscription services to be off-line during the planned 6 hour maintenance window. However, ftp access to completed orders will still be available to users. If you have any questions, please contact CLASS Help Desk

#### Attention CLASS users (09/10/13):

On September 19, 2013, one of the CLASS sites will change IP addresses for ftp.class.ncdc.noaa.gov from 152.53.15.180 to 204.62.251.180. If you have firewall rules including this IP address, please update them accordingly. If you have questions, please contact class.help@noaa.gov

#### Attention Suomi NPP Users:

The most recent global NPP operational products are now available in daily tar files for quick and easy downloads at: ftp://ftp-npp.class.ngdc.noaa.gov/. Please see the NPP help page for instructions. Up to the most recent 90 days of data will be available for direct online access.

#### Attention CORS users (07/2013):

The National Geodetic Survey's CORS data archived at the National Geophysical Data Center has been transitioned into CLASS. The data collections include RINEX since 1994 and raw GPS from selected CORS sites since 2004. The original at-sampling rate was retained except where there was only the 30-second decimated rate data. For more info see the CORS CLASS search page.

#### Attention Metop users (08/14/2013):

With the exception of GOME Level 2 data, all Metop-B level 1b and 1c satellite data is now available beginning January 15, 2013 (IASI L1c starts on May 16, 2013). Pre-operational data collected prior to those dates remains restricted. Please contact the **CLASS Help Desk** if assistance is needed.

Metop-A Outgoing Longwave Radiation dataset is now available since July 31, 2013.

#### Suomi NPP data access status (09/06/13):

Below is a list of S-NPP products released to the public and now available through CLASS. The complete list of products along with the begin dates of product availability are located on the **Suomi NPP FAQ** page. The remaining NPP products will be released to the user community over a time frame of several months. Please note that all newly released products are at 'Beta' maturity level as defined in the **Product Maturity Level page**. Details of high priority issues related to the data quality are contained in the Readme files provided by the NPP Project Scientist.

 Defense Meteorological Satellite Program (DMSP)

Suomi National Polar-orbitir

Partnership (NPP)

CLASS

NPP Advanced Technology Microwave Sounder (ATMS)

NPP Clouds and Earth Radiar Energy System (CERES)

NPP Cross-track Infrared Sounder combined with the Advanced Technology Microwave Sounder (CRIMSS

NPP Cross-track Infrared Sounder (CrIS)

NPP Auxiliary Files (NP\_AUX)

NPP Cal/Val Investigator Containers(NP\_CONTR)

NPP Documentation (NPDOC

NPP Retained Intermediate Products - Gridded (RIP\_GRI

NPP Mission Notices (NP\_MSNNTCE)

NPP Retained Intermediate Products - Non-Gridded (RIP\_NOGRD)

NPP Official Dynamic Ancilla Data (NP\_ODAD)

NPP Official Static Ancillary Data (NP\_OSAD)

NPP Spacecraft (NP\_SPCRFT

NPP Software Release Pkg (NP\_SW)

NPP Test Data Release Pkg (NP\_TD)

NPP Ozone Mapping and Profiler Suite (OMPS)

NPP Visible/Infrared Imager/Radiometer Suite (VIII

Sea Surface Temperature da
(SST)
 PADARSAT

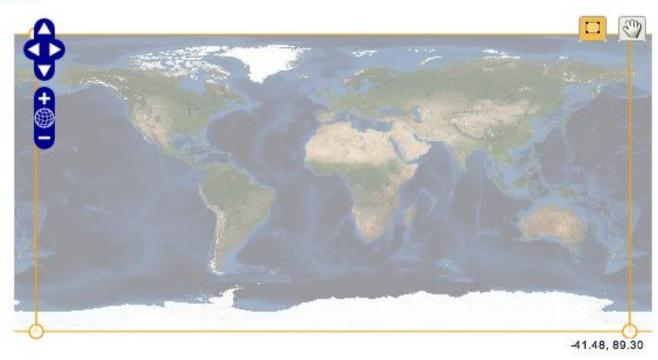
### Search - VIIRS

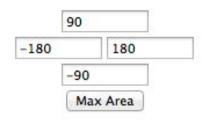
#### **Data Description**

Visible/Infrared Imager Radiometer Suite - The Visible/Infrared Imager/Radiometer Suite collects visible/infrared imagery and radiometric data. Data types include atmospheric, clouds, earth radiation budget, clear-air land/water surfaces, sea surface temperature, ocean color, and low light visible imagery. VIIRS contributes to 23 Environmental Data Records (EDRs) and is the primary instrument for 18 EDRs.

#### Details - Metadata, Documentation

#### Spatial





Note: XY Plane searches are resized to enforce a minimum lat/lon difference of 0.1 degrees.

#### Temporal

(maximum range is 366 days)



Specify the range of the times for: O Each Day Or I The Entire Range Of Days

#### Advanced Search

#### Datatype

#### Sensor Data Record

VIIRS Day Night Band SDR (public 02/07/2012) VIIRS Imagery Band 01 SDR (public 02/07/2012) VIIRS Imagery Band 02 SDR (public 02/07/2012) VIIRS Imagery Band 03 SDR (public 02/07/2012) VIIRS Imagery Band 04 SDR (public 02/07/2012) VIIRS Imagery Band 05 SDR (public 02/07/2012) VIIRS Moderate Resolution Band 01 SDR (public 02/07/2012) VIIRS Moderate Resolution Band 02 SDR (public 02/07/2012) VIIRS Moderate Resolution Band 03 SDR (public 02/07/2012) VIIRS Moderate Resolution Band 04 SDR (public 02/07/2012) VIIRS Moderate Resolution Band 05 SDR (public 02/07/2012) VIIRS Moderate Resolution Band 06 SDR (public 02/07/2012) VIIRS Moderate Resolution Band 07 SDR (public 02/07/2012) VIIRS Moderate Resolution Band 08 SDR (public 02/07/2012) VIIRS Moderate Resolution Band 09 SDR (public 02/07/2012) VIIRS Moderate Resolution Band 10 SDR (public 02/07/2012) VIIRS Moderate Resolution Band 11 SDR (public 02/07/2012) VIIRS Moderate Resolution Band 12 SDR (public 02/07/2012)

#### Node

Ascending
 Descending
 Either







VIRO MODERALE RESOLUTION BANG TO SDR (public 02/07/2012)

#### Raw Data Record

VIIRS Diagnostic RDR (none available)

VIIRS Memory Dump RDR (public 02/07/2012)

VIIRS Science RDR (public 02/07/2012)

VIIRS Telemetry Diagnostic RDR (none available)

VIIRS Telemetry RDR (public 02/07/2012)

#### Intermediate Product

VIIRS Cloud Mask Intermediate Product (public 05/02/12)

VIIRS Quarterly Surface Type IP

#### Geolocation

VIIRS Aerosol (aggregated) EDR Ellipsoid Geolocation (public 05/02/2012)

VIIRS Cloud Aggregated EDR Ellipsoid Geolocation (restricted)

VIIRS Day Night Band SDR Ellipsoid Geolocation (public 02/07/2012)

VIIRS Image Bands EDR GTM Geolocation (public 02/07/2012)

VIIRS Image Bands SDR Ellipsoid Geolocation (public 02/07/2012)

VIIRS Image Bands SDR Ellipsoid Terrain Corrected Geolocation (public 02/07/2012)

VIIRS Moderate Bands SDR Geolocation (public 02/07/2012)

VIIRS Moderate Bands SDR Terrain Corrected Geolocation (public 02/07/2012)

VIIRS Near Constant Contrast (NCC) EDR Ground Track Mercator (GTM) Geolocation (public 07/18/2012)

VIIRS Net Heat Flux EDR Geolocation (restricted)

#### Enviromental Data Record

VIIRS Aerosol Optical Thickness (AOT) EDR (public 05/02/2012)

VIIRS Cloud Base Height EDR (public 04/27/2013)

VIIRS Cloud Cover Layers EDR (public 04/27/2013)

VIIRS Cloud Effective Particle Size EDR (public 04/27/2013)

VIIRS Cloud Optical Thickness EDR (public 04/27/2013)

VIIRS Cloud Top Height EDR (public 04/27/2013)

VIIRS Cloud Top Pressure EDR (public 04/27/2013)

VIIRS Cloud Top Temperature EDR (public 04/27/2013)

VIIRS Ice Surface Temperature EDR (public 03/14/2013)

VIIKS Sea Surface Temperature EDK (public 01/22/2012)

VIIRS Snow Cover/Depth Binary Map EDR (public 03/14/2013)

VIIRS Snow Cover/Depth Snow Fraction EDR (public 03/14/2013)

VIIRS Surface Albedo EDR (restricted)

VIIRS Surface Type EDR (public 01/29/2013)

VIIRS Suspended Matter EDR (public 05/12/2012)

VIIRS Vegetation Index EDR (public 05/02/2012)

#### Application Related Product

VIIRS Active Fires ARP (public 04/03/2012)

#### Search

to place small order after reviewing inventory and granule metadata, including browse images when available.

Quick Search & Order

to place large order without reviewing inventory or granule (file) metadata.

Save Criteria

Load Criteria

Dataset Name/Granule ID/Beginning Orbit Number View

Reset